Map 35 Lot 1.2 Site Visit October 6, 2022

## Buffer Strip: more than 25 ft but cut low




# Required to maintain a 25 ft buffer strip from top of coastal bank




#### Path to dock from bottom of hill



# Dock looking from end







## Float stops.






# Old path. Area not well vegetated





Example of what buffer strip should look like. This is on this property as well.





# Remanents of old pad for dock



## Still some erosion on old path

